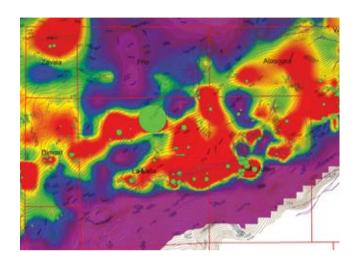
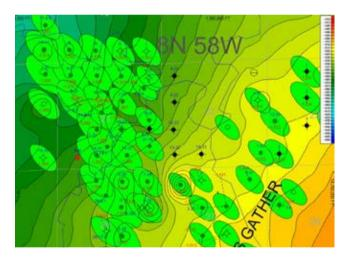



# Streamline interpretation, optimize play analysis, and make confident decisions using IHS Petra







#### **Geologist**

- · Identify area of interest
- · Integrate well, log and seismic information
- · Target drilling and recompletions

#### **Drilling Engineer**

- Derive surface and profile plans
- · Analyze planned borehole paths
- · Perform cost estimates and analysis

#### **Reservoir Engineer**

- · Identify recompletion & drilling opportunities
- · Optimize production and recovery
- Analyze reservoir trends

#### **Completion Engineer**

- · Model completion performance
- Provide technical specifications and operating instructions
- Optimize completion & workover designs and operations

#### **Production Engineer**

- · Evaluate separation of produced fluids
- Monitor downhole flow control
- Maximize profitability

#### **Technologist**

- Load information
- · Verify and quality check information
- · Collaborate on project development

#### **Petrophysicist**

- · Understand reservoir properties
- · Perform well, core & log analysis
- · Build reservoir models
- · Evaluate reservoir models

#### Manager

- · Assess strategy
- · Manage risk
- · Ensure compliance

# From to completion, energy critical information and analytical tools you can count on

Petra is a unique solution for data management, manipulation, visualization and integration of geological, geophysical and engineering data. You can quickly visualize results using mapping, cross-sections, seismic interpretations, log plots, cross-plots, production and reservoir analysis and 3D visualization.

Petra also features direct links to the following IHS applications.

- IHS Kingdom®
- AccuMap®
- Enerdeq Web Services
   (U.S. Well & Production database,
   International Well database)
- GeoSyn™

- Information HUB™
- LOGarc™
- PowerTools®
- Enerdeq Browser

# **Build your Petra project using IHS energy critical information**

#### **IHS Well Information**

- Access a database of more than 3.5 million current and historic well records easily via Petra and other applications, including exclusive data not available through other agencies
- Rely on continuously updated information including well header, formation tops, logs run, completions, production tests and more to ensure the highest level of currency IHS Raster & Digital Well Log Information

#### **IHS Raster & Digital Well Log Information**

- Access extensive log information, including over 2 million depth-registered raster images, more than 300,000 digital logs and over 13 million curve feet per month added through digitizing
- Accuracy is verified at each step of the loading process, ensuring compliance to API and LAS standards by comparing digital logs to raster well logs of hard copies

#### **IHS Production Information**

- Access and integrate production information with IHS Well Information within days of receipt from the source regulatory authorities to ensure the highest level of currency
- Obtain production figures for all fluids, operation hours, injection records, ratios and cumulative values

#### **IHS Directional Survey Information**

- Use IHS Directional Survey Information to determine potential productivity, pressure, permeability and extent of oil or gas reservoirs or formations in open well bores
- Understand the wellbore path from surface to reservoir, particularly for unconventional plays and when using interpretation software such as Petra

#### **IHS Interpreted Formation Tops Information**

- Use to map gross geologic structures within a consistent stratigraphic framework for an entire basin
- · Increase your knowledge of depositional environments
- · Validate new and existing prospects against an unbiased dataset and in a regional context



Challenge Solution **Related Tools** How do I effectively and efficiently Petra's direct connection to IHS information Well & Production Information analyze and manage vast amounts enables you to download multiple sources of IHS Well Log Information of information and build information for immediate use in Petra and other · Drill Stem Test Information accurate models? IHS applications. It also ensures that you have AccuMap the most up-to-date information available. Within Enerdeg Browser Petra, utilize the Map, Log Correlation, Cross Section and 3D Visualization Modules and more eTriever to model and analyze your area(s) of interest. LOGarc How can I develop a short list of "hot" Identify top producing areas and production FieldDIRECT areas and develop prospects and thresholds in your area of interest with Well PowerTools operating strategies? and Production information from IHS. Then, use Petra's Decline Analysis functionality and the new Directional Well Module to study stimulation strategies. How can I plan for the future Analyze trends, devise depletion strategies FieldDIRECT production and depletion of and manage reservoirs using Petra's Group PowerTools my reservoirs? Production Plot and Decline Curve Analysis • Well & Production Information modules. Calculate hydrocarbon recoveries Well Log Information based on established industry models using • Interpreted Formation Tops Petra's Advanced Volumetrics module. How do I quickly evaluate a prospect? Estimate future declines, determine reservoir PowerTools pressure, and map ultimate recoverable gas, • IHS Well & Production Information cumulative gas and gas decline rates using AccuMap Petra's Decline Analysis, Volumetrics and Map · Enerdeg Browser modules. Create a template for wells in an evaluation area that share common analysis needs, speeding up the evaluation process for multiple leases. I need to benchmark production for Characterize production performance of key PowerTools

reservoirs as benchmarks. Evaluate specific well

performance after treatment types.

**Well & Production Information** 

PERFORM

tight gas sand reservoirs and see

enhanced production.

what kinds of treatment plans have

### **IHS Petra Modules**

#### IHS Petra® 3D Visualization Module

Display geological information in 3D for analysis, well planning and presentation.

Petra's integrated 3D Visualization Module is designed to give geologists, engineers, technologists and geophysicists the ability to produce a complete three dimensional view of their Petra projects.

#### IHS Petra® Advanced Volumetrics Module

Quickly perform volumetric and fluid recovery calculations for both oil and gas reservoirs.

Petra's Advanced Volumetrics Module provides you with both deterministic and probabilistic methods to calculate hydrocarbon recoveries based on well-established industry correlations and models.

With Petra, you can quickly perform volumetric computations and calculate recovery efficiencies using deterministic and probabilistic models. Deterministic models are based on average reservoir and fluid properties, while probabilistic reserves are calculated using Monte Carlo simulation, which outputs statistical reports and probability graphs based on various distributions of reservoir parameters.

#### **IHS Petra® Cross Section Module**

Display and analyze your data graphically.

Petra's integrated Cross Section Module provides the base for producing easily customizable cross section displays, in addition to rapid editing of data and production of stunning graphical outputs.

#### IHS Petra® Directional Well Module

New Functionality to Plan, Analyze and Display Horizontal & Directional Wells.

Petra's integrated Directional Well Module provides a new interface to improve your horizontal and directional drilling workflows. With Petra, you can:

- Enhance gridded surfaces with repeated tops along horizontal wellbores
- · Quickly plan wells and load drilling data
- · Analyze horizontal well performance and post results
- And much more

#### **AccuMap**

AccuMap provides desktop access to numerous upto-date databases, including land, well, pressure, production, pipelines, core, reserves and logs for the Western Canadian Sedimentary Basin and Frontier areas, as well as Montana, North Dakota and Wyoming. Information from AccuMap can be exported directly into Petra to perform in-depth analysis of well-centric data. (Canada & U.S.)

#### **IHS Petra® Log Correlation Module**

Pick tops across new areas with unprecedented speed. Petra's integrated Log Correlation Module is designed to increase the speed and ease with which you pick tops across a basin or play.

#### IHS Petra® Map Module

Display and analyze your data graphically.

Petra's integrated Map Module provides the base for producing easily customizable map displays and allows you to quickly edit data and create cross sections. With Petra, you can easily load, edit and display cartographic data, including grid and culture information, to assist in reservoir analysis and location picking.

#### IHS Petra® Production Group Plot Module

Display and analyze historical and average production data for any set of wells.

Petra's integrated Production Group Plot Module allows you to analyze trends, devise depletion strategies and manage reservoirs. Its simple interface makes it easy to display monthly production data for a set of wells, including summing, averaging, or time-normalizing production data.



## **Enhance your integrated decision support tools**

#### **Direct Connect**

Direct Connect enables you to seamlessly connect to and automatically populate or update your projects with IHS information, providing you with the most current Information in your specified area of interest. Information currently available via Direct Connect includes:

- Well and Production Information
- Directional Surveys
- Digital and Raster Well Logs
- · Grid and Culture Information

#### **Kingdom**

Kingdom is the most used geophysical solution in the world. It allows geoscientists to make more accurate decisions on where to drill for oil and gas. Kingdom has an uncompromised level of integration with additional Kingdom modules for geological capabilities, microseismic data, advanced attribute generation, AVO analysis, 3-dimensional interpretation workspace. Its scalable, multi-user database allows the entire asset team to work on the largest data sets and accomplish their work quickly and collaboratively.

#### GeoSyn

Powerful, cost effective and easy-to-use, GeoSyn is a synthetic generation, cross-plotting, AVO analysis and 2D modeling package designed for geoscientists. Quickly move from information access and viewing, to analysis, to exporting synthetics and 2D models into Petra. GeoSyn enables you to test multiple scenarios to achieve the best results, and continues to incorporate important new functionality for geophysicists including cross-plotting and enhanced cross sections designed specifically for geologist. (Global)

#### **AccuMap**

AccuMap provides desktop access to numerous upto-date databases, including land, well, pressure, production, pipelines, core, reserves and logs for the Western Canadian Sedimentary Basin and Frontier areas, as well as Montana, North Dakota and Wyoming. Information from AccuMap can be exported directly into Petra to perform in-depth analysis of well-centric data. (Canada & U.S.)

#### **Enerdeg Browser**

IHS Enerdeq® Browser enables you to quickly access the information you need for any E&P specialty. In just a few minutes you can map, query, browse, and export the most current U.S. data. Petra features a direct link to Enerdeq Browser, enabling you to stream-line workflows, have the most current data required and make business decisions faster. (U.S.)

#### **LOGarc**

LOGarc is a well information management system, powerful enough for your enterprise, yet easy enough for everyone in your organization to use. LOGarc offers a simplified workflow, meaning you can seamlessly integrate well log information with existing in-house mapping and analysis tools like Petra. Concurrent access to multiple disparate databases from any location with Internet access is another feature that makes LOGarc a flexible management system. (Global)

#### **PowerTools**

PowerTools is a powerful, cost effective and easy-to-use analytical tool for evaluating reserves and economics. Evaluate lease and well production performance with decline curve analysis capabilities. PowerTools also includes multiple lease and well displays, and simultaneous display of multiple forecasts. Add volumetrics calculations and pressure analysis to your evaluation to enhance your reserves interpretation and provide more complete results. PowerTools is linked directly to Petra, meaning you can create or add projects directly from a Petra database into PowerTools and export multiple PowerTools results to zone table cases in Petra. (U.S.)

#### **FieldDIRECT**

FieldDIRECT is a field-to-office service that captures daily field production information and stores it in a secure server for you and your team to analyze immediately, allowing you to gain insights into trends and identify and remedy production slowdowns. FieldDIRECT provides graphs, pivot tables, variance reports, monthly and daily allocated production reports at readings and pressures. FieldDIRECT has a direct connection to Petra, allowing geologists, engineers and business and operations manager to conduct historical trending, analyze ROI on workovers and perform reservoir analysis. (U.S.)

#### **ABOUT IHS**

IHS (NYSE: IHS) is the leading source of information, insight and analytics in critical areas that shape today's business landscape. Businesses and governments in more than 165 countries around the globe rely on the comprehensive content, expert independent analysis and flexible delivery methods of IHS to make high-impact decisions and develop strategies with speed and confidence. IHS has been in business since 1959 and became a publicly traded company on the New York Stock Exchange in 2005. Headquartered in Englewood, Colorado, USA, IHS is committed to sustainable, profitable growth and employs approximately 8,000 people in 31 countries around the world.

#### PETRA CUSTOMER CARE

1-800-447-2273 x3 7:00 AM CST - 6:00 PM CST

Email: petrasupport@ihs.com

User Forum: http://ihscommunity.com/energy

Web: www.ihs.com

subsidiary companies, all rights reserved.

